

June 27, 2023

Shares Issued and Outstanding: 65,650,060

TSX-V: MRZ OTC: MRZLF

Mirasol Advances Maiden Drill Campaign Testing Initial Targets at Flagship Sobek Copper Project in Chile

- Sobek is located 7 km directly west of Filo Mining's Filo del Sol Project and 3 km from NGEx's new discovery at Potro Cliffs
- 500-line kilometer Airborne Mobile MT geophysical survey completed over Sobek Central and Sobek North
- Compelling high-priority drill targets outlined by the Airborne Mobile MT survey coincident with geochemical anomalies and select high-grade surface samples
- Maiden drill campaign advances, testing first of several priority targets two holes for a total of almost 950m completed

VANCOUVER, BC, June 27, 2023 — Mirasol Resources Ltd. (TSX-V: **MRZ**) (OTC: **MRZLF**) (the "**Company**" or "**Mirasol**") is pleased to report that the 2022/23 exploration program was successfully advanced at the Company's 100%-owned Sobek Copper-Gold Project ("Sobek") in the Vicuña Copper-Gold-Silver District of Chile with the completion of the airborne Mobile MT survey and the start of the maiden drill program. Sobek was originally staked based on prospective local structural architecture prior to the 2021 discovery of the high-grade feeder zone at the Filo del Sol gold-copper deposit located 7 km to the east and NGEx Minerals discovery at Potro Cliffs 3 km to the east.

"The potential for discovery at the high-profile Vicuña Copper-Gold district has motivated us to advance Sobek from initial boots-on-the-ground exploration to the maiden drill campaign at an extraordinary pace. We will maintain this momentum and plan to continue drilling as soon as the weather allows for access in just a few months," Mirasol's President Tim Heenan stated. "The recently completed airborne Mobile MT survey returned multiple compelling geophysical responses coincident with geochemical anomalies and encouraging geological observations with clear evidence of advanced stage hydrothermal activity and alteration. Impressive precious and base metals results, including new multi-gram gold results from select rock grab samples at both the Sobek Central VN-Zone and Sobek North El Potro Zone elevate the importance of both target areas which will be prioritized when drilling resumes."

High-Profile Vicuña Copper-Gold-Silver District

Sobek was staked in 2016 based on the prospective geological environment and the local structural architecture with a compelling north-northeast trending mineralized structural corridor crosscut by a north-northwest trending deep-seated trans-cordilleran lineament. This is a common structural configuration hosting several southern Andes metal deposits in both Chile and Argentina.

Sobek comprises a large block of property totaling 11,120 ha of exploration claims in three strategic locations, the North, Central and South blocks within the **Vicuña Copper-Gold-Silver District**. The high-profile district includes multiple deposits in close proximity of Sobek, including the **Filo del Sol** mid-Miocene epithermal porphyry gold-copper deposit 7 km to the east; the recent NGEx discovery at **Potro Cliffs** 3 kilometers to the east, the **Josemaria** copper-gold project 10 km to the east-northeast; the **Los Helados** Porphyry copper-gold breccia system 20 km to the northeast; and the giant Eocene **El Morro** Porphyry copper-gold deposit 16 km to the west-southwest.

Figure 1: High-Profile Vicuña Copper-Gold-Silver District Regional Map

<u>Airborne Mobile MT Geophysical Survey Outlines High-Priority Targets</u>

Mirasol completed a 500-line km Airborne Mobile MT survey (75 sq.km) covering the entire Sobek Central area including the CLP, Central Breccia and the VN zones with tightly spaced (100m) helicopter flown lines. At Sobek North a small area of Mobile MT coverage was accomplished (13 sq.km) prior to demobilization of the MT system. The Airborne Mobile MT has high-definition depth penetration to greater than 800m depth below surface and has been proven effective in defining targets in high-sulfidation epithermal (HSE) and porphyry systems elsewhere in Chile. The survey has outlined a very striking cluster of MT anomalies in the area just south of the Central Breccia zone, and another immediately south of the high-grade gold from select surface sample anomalies at the VN-Zone. Interpretation of these anomalies suggest they represent intrusive centers. The Central Breccia, and both the VN-Zone and VN-Zone north lie on the peripheral rims of these oval shaped MT responses. These Mobile MT targets were the initial focus of this season's maiden drill campaign at Sobek Central.

Figure 2: Compelling Airborne Mobile MT Geophysical Survey Targets

<u>Sobek Central – Advancing Maiden Drill Campaign</u>

Based on the results from the Mobile MT survey, geochemical soil anomalies and select surface rockchip results Mirasol initiated the maiden drill campaign at Sobek Central. Drill hole SB-DDH-001 targeted the Sobek Central Breccia zone and was stopped at a depth of 352m. The second hole, SB-DDH-002, targeted the rim of a large, strong oval shaped Mobile MT response located 500m directly south-southeast of the Central Breccia Zone. The hole reached a depth of 586m before being halted due to the onset of winter weather conditions. Both targets will require follow-up drilling. With the completion of the access road to the VN-Zone at a higher elevation this target will be a priority when the drill campaign resumes in the fourth quarter.

Sobek Central: VN-Zone Prospecting Results

High gold grades continued to be recovered from prospecting at the VN-Zone, with results up to 5.0 g/t gold and 2200 ppm copper being sourced from recent select grab samples from the VN-Zone (see Table 1). Another new occurrence of mineralized veins was recently exposed along the road cut enroute to the VN-Zone, located approximately 1.4 km north-northeast of the VN-Zone. Samples collected from this new road-cut exposure returned values of 1.37 g/t gold and 663 ppm copper, and 0.54 g/t gold and 411 ppm copper. These gold results continue to be sourced from "Maricunga Type" quartz-magnetite veinlets with argillized margins. The "M" veinlets are seen to contain anomalous values of copper (2220 ppm), which is typical in gold-copper "Maricunga Type" porphyry deposits. The VN-Zone targets will be the first area of focus for next seasons continuation of the maiden drill campaign at Sobek Central.

Table 1: Updated Anomalous Gold in Select Rock Samples from the VN Zone

PROJECT	SAMPLE_ID	TARGET	WGS84_LONG	WGS84_LAT	Au-g/t	Cu-ppm	Ag-ppm	Mo-ppm	Pb-ppm	Zn-ppm
Sobek-Central	MCR0026565	VN-Zone	-69.739000	-28.502140	5.03	2200	1.11	1.02	10.2	48
Sobek-Central	MCR0026023	VN-Zone	-69.738930	-28.501930	4.50	468	0.61	0.72	90.1	95
Sobek-Central	MCR0026063	VN-Zone	-69.738420	-28.501950	2.82	1300	0.52	0.92	24	68
Sobek-Central	MCR0025102	VN-Zone	-69.739010	-28.502100	1.61	767	0.49	0.47	12.7	40
Sobek-Central	MCR0025103	VN-Zone	-69.739260	-28.502110	1.04	260	0.3	2.45	17.7	38
Sobek-Central	MCR0026062	VN-Zone	-69.738950	-28.502180	0.33	178.5	0.15	0.58	15.5	46
Sobek-Central	MCR0024669	VN-Zone	-69.739602	-28.501870	0.24	234	0.24	4.08	12.8	36
Sobek-Central	MCR0026022	VN-Zone	-69.739100	-28.502010	0.23	289	0.1	0.64	16.7	39
Sobek-Central	MCR0026003	VN-Zone	-69.738635	-28.502170	0.17	73.4	0.17	1.23	21.2	66
Sobek-Central	MCR0026012	VN-Zone	-69.739230	-28.502330	0.15	95.1	0.16	7.87	6	18
Sobek-Central	MCR0026560	VN-Zone	-69.739020	-28.502510	0.15	118	0.16	3.88	12.6	25
Sobek-Central	MCR0025104	VN-Zone	-69.739490	-28.502080	0.12	100	0.21	4.54	5.4	15
Sobek-Central	MCR0026682	VN-Zone (North)	-69.732280	-28.491207	1.37	663	0.39	0.5	28.7	159
Sobek-Central	MCR0026681	VN-Zone (North)	-69.733305	-28.491340	0.54	411	0.23	0.71	12.3	112
Table showing samples >0.10 g/t Au (ppm) - from population of 73 samples = 19% (>0.10 g/t Au (ppm))										

Sobek North: El Potro (East & West) Prospect

Mineralization at the El Potro East Zone located at the southeast corner of Sobek North has been extended further to the east and is now within 3 km west of NGEx's recent discovery at the **Potro Cliffs** project in Argentina. The newly encountered areas of interest within the El Potro Zone appear to host an area of "lithocap type" alteration and mineralization. Select rock chip samples have returned values ranging from 0.10 to a high of 4.3 g/t gold with associated silver from 0.30 up to— 25.9 g/t. The geochemistry is distinct from the more "porphyry-like" geochemical signature returned from the El Potro West Zone, located at a lower elevation, 450m (ASL) below El Potro East. Potro East displays higher gold and silver values, with overall lower associated base metals than seen at Potro West.

Table 2: Updated Sobek North - El Potro East Select Rock Chip Grab Sample Geochemical Results

PROJECT	SAMPLE_ID	TARGET	WGS84_LONG	WGS84_LAT	Au-g/t	Ag-ppm	Cu-ppm	Мо-ррт	Pb-ppm	Zn-ppm
Sobek North	MCR0026571	El Potro East	-69.679502	-28.444595	0.12	0.5	361	8	967	576
Sobek North	MCR0026574	El Potro East	-69.679634	-28.439639	0.03	0.6	224	2	231	1650
Sobek North	MCR0026578	El Potro East	-69.677810	-28.445910	0.01	0.3	19	1	84	1180
Sobek North	MCR0026580	El Potro East	-69.680100	-28.445960	0.06	1.7	60	12	1340	467
Sobek North	MCR0026581	El Potro East	-69.679880	-28.445890	0.14	4.5	742	11	246	1805
Sobek North	MCR0026584	El Potro East	-69.679960	-28.444540	0.06	8.7	102	1	958	438
Sobek North	MCR0026592	El Potro East	-69.671560	-28.436570	0.74	25.9	15	3	1215	90
Sobek North	MCR0026595	El Potro East	-69.670700	-28.436320	0.20	3.0	13	8	532	205
Sobek North	MCR0026596	El Potro East	-69.671310	-28.436300	0.13	10.1	13	3	202	230
Sobek North	MCR0026598	El Potro East	-69.671430	-28.436380	0.31	12.8	8	4	341	146
Sobek North	MCR0026599	El Potro East	-69.671270	-28.435720	0.09	2.4	4	4	335	43
Sobek North	MCR0026600	El Potro East	-69.672270	-28.435540	0.26	6.4	16	7	1450	49
Sobek North	MCR0026651	El Potro East	-69.672710	-28.434490	4.30	11.9	41	6	463	103

Table 3: Updated Sobek North - El Potro West Select Rock Chip Grab Sample Geochemical Results

PROJECT	SAMPLE_ID	TARGET	WGS84_LONG	WGS84_LAT	Au-g/t	Ag-ppm	Cu-ppm	Mo-ppm	Pb-ppm	Zn-ppm
Sobek North	MCR0024466	El Potro West	-69.691945	-28.431628	0.001	0.1	13	19.5	38	48
Sobek North	MCR0024467	El Potro West	-69.691988	-28.431530	0.007	4.1	253	2.2	2470	1250
Sobek North	MCR0024470	El Potro West	-69.692130	-28.431600	0.002	1.7	42	3.2	2290	207
Sobek North	MCR0024471	El Potro West	-69.691353	-28.431303	0.001	0.1	6	51.5	20	18
Sobek North	MCR0024478	El Potro West	-69.691093	-28.432282	0.001	0.1	13	42.6	17	28
Sobek North	MCR0024479	El Potro West	-69.691227	-28.432345	0.007	2.1	11	16.3	175	216
Sobek North	MCR0024904	El Potro West	-69.681480	-28.432370	0.001	0.0	4	5.2	11	26
Sobek North	MCR0025110	El Potro West	-69.693800	-28.436200	0.014	95.0	4580	29.1	6560	256
Sobek North	MCR0025112	El Potro West	-69.693700	-28.436200	0.017	47.5	6580	105.5	7930	484
Sobek North	MCR0025113	El Potro West	-69.693700	-28.436300	0.001	35.4	1600	14.1	2680	417
Sobek North	MCR0025118	El Potro West	-69.691700	-28.433500	0.067	16.4	1945	16.2	13700	4630
Sobek North	MCR0025174	El Potro West	-69.691350	-28.432340	0.001	0.5	35	3.5	553	1160
Sobek North	MCR0025176	El Potro West	-69.692500	-28.432570	0.001	1.3	16	3.5	2670	1125
Sobek North	MCR0025177	El Potro West	-69.692500	-28.432570	0.003	24.5	1240	3.3	57400	2000
Sobek North	MCR0025193	El Potro West	-69.691570	-28.432030	0.001	0.6	41	2.1	233	1120
Sobek North	MCR0025231	El Potro West	-69.690560	-28.432190	0.001	0.7	287	77.9	31	21
Sobek North	MCR0025232	El Potro West	-69.691180	-28.432420	0.002	1.1	42	16.6	812	134
Sobek North	MCR0025233	El Potro West	-69.691390	-28.432330	0.005	4.5	486	3.0	3090	2940
Sobek North	MCR0025234	El Potro West	-69.691310	-28.432350	0.005	1.3	62	3.8	2070	2130
Sobek North	MCR0025236	El Potro West	-69.691480	-28.432180	0.002	1.6	213	1.6	427	686
Sobek North	MCR0025244	El Potro West	-69.691060	-28.433590	0.038	2.0	19	5.3	248	704
Sobek North	MCR0025250	El Potro West	-69.692190	-28.432300	0.006	3.8	26	2.9	8390	3510
Sobek North	MCR0025261	El Potro West	-69.686240	-28.429730	0.001	0.2	8	12.3	44	20
Sobek North	MCR0026095	El Potro West	-69.683820	-28.430900	0.009	5.7	688	2.6	855	117

About Mirasol Resources Ltd

Mirasol is a well-funded exploration company with 19 years of operating, permitting and community relations experience in the mineral rich regions of Chile and Argentina. Mirasol controls 100% of the high-grade Virginia Silver Deposit in Argentina and is currently self-funding exploration at two flagship projects, Sobek and Inca Gold, both located in Chile. Mirasol also continues to advance a strong pipeline of highly prospective early and mid-stage projects.

For further information, contact:

Tim Heenan, President

or

Troy Shultz, Vice President Investor Relations

Tel: +1 (604) 602-9989

Email: contact@mirasolresources.com
Website: www.mirasolresources.com

Qualified Person Statement: Mirasol's disclosure of technical and scientific information in this press release has been reviewed and approved by Tim Heenan (MAIG), the President for the Company, who serves as a Qualified Person under the definition of National Instrument 43-101.

QAQC: Mirasol applies industry standard exploration sampling methodologies and techniques. All geochemical rock chip, soil, and stream sediment samples are collected under the supervision of the company's geologists in accordance with industry practice. Geochemical assays are obtained and reported under a quality assurance and quality control (QA/QC) program with insertions of controls (standards, blanks and duplicates) submitted to the laboratory. Samples were

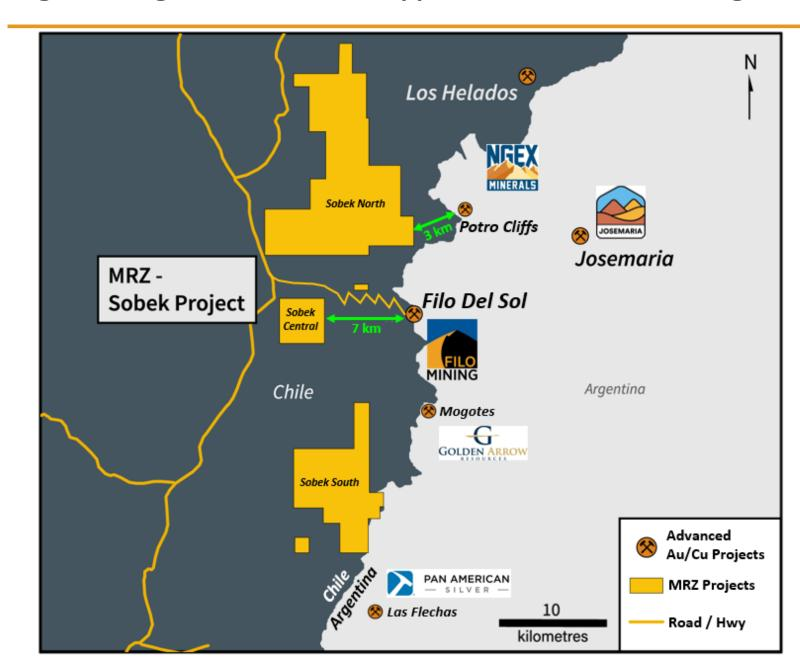
dispatched to ALS Global - Geochemistry Analytical Lab, in Santiago, Chile, an ISO 9001:2015 accredited laboratory, which is independent from the Company. Rock chip samples (1-3kg) were prepared with PREP31, and analysed by Au_ICP21 and ME-MS61. The soil samples were prepared with PUL-31, analysed by Au_ICP21 and ME-MS61. Assay results from rock chip, soil stream sediment, channel, trench, and drill core samples may be higher, lower or similar to results obtained from surface samples due to surficial oxidation and enrichment processes or due to natural geological grade variations in the primary mineralization.

Forward Looking Statements: The information in this news release contains forward looking statements that are subject to a number of known and unknown risks, uncertainties and other factors that may cause actual results to differ materially from those anticipated in our forward-looking statements. Factors that could cause such differences include: changes in world commodity markets, equity markets, costs and supply of materials relevant to the mining industry, change in government and changes to regulations affecting the mining industry and to policies linked to pandemics, social and environmental related matters. Forward-looking statements in this release include statements regarding future exploration programs, operation plans, geological interpretations, mineral tenure issues and mineral recovery processes. Although we believe the expectations reflected in our forward-looking statements are reasonable, results may vary, and we cannot guarantee future results, levels of activity, performance or achievements. Mirasol disclaims any obligations to update or revise any forward-looking statements whether as a result of new information, future events or otherwise, except as may be required by applicable law.

Neither the TSX Venture Exchange nor its Regulation Services Provider (as that term is defined in the policies of the TSX Venture Exchange) accepts responsibility for the adequacy or accuracy of this release.

Figure 1: High-Profile Vicuña Copper-Gold-Silver District Regional Map

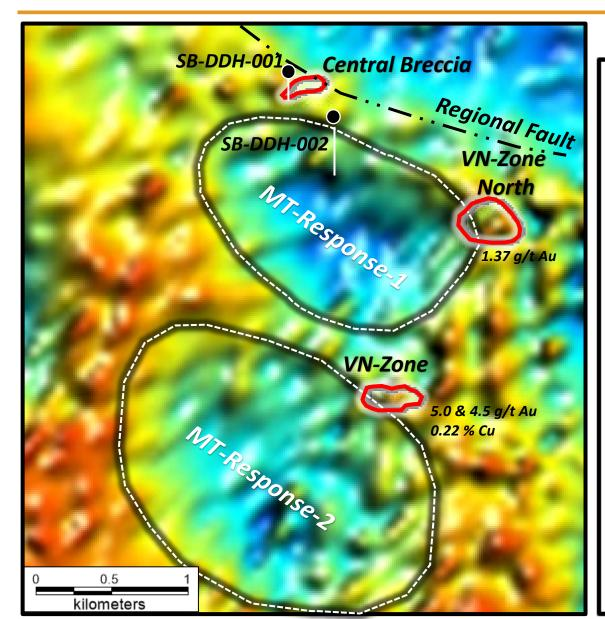


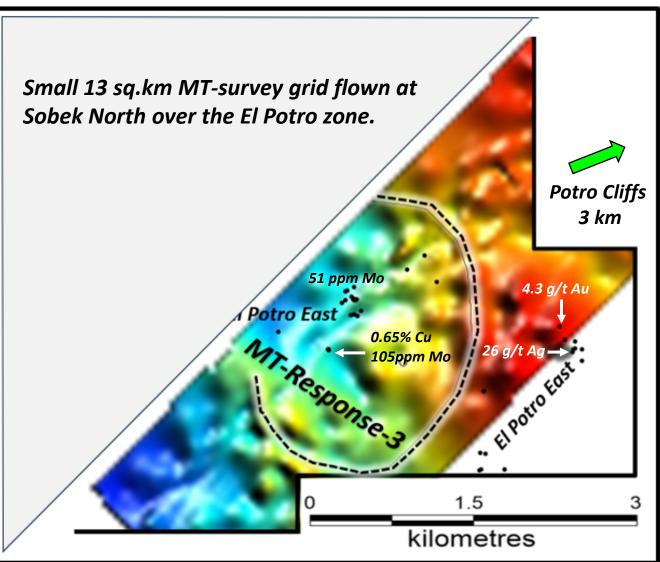


1

Figure 2: Compelling Airborne Mobile MT Geophysical Survey Targets







Sobek Central – Oval Shaped MT Responses

Sobek North (SE Corner) - El Potro - Oval Shaped MT Response